Part I Part I

## **WHAT IS VISION 2050?**

Vision 2050 restructured the Orange County Comprehensive Plan, reorganizing policies with a focus on resiliency, placemaking, affordability, context- driven planning and performance-based development.

To meet the needs of the 21st century, Vision 2050 adopted a new planning framework, which reframes policies to focus on resiliency, placemaking, affordability, context-driven planning, and performance-based development while remaining compliant with Florida Statutes Chapter 163.

As Orange County's population continues to grow over the next years, this updated roadmap will set us on a more sustainable and equitable path for the next 30 years.

Vision 2050 is divided in 10 chapters that outline goals, objectives, and policies that will shape our community.



Vision 2050's new planning framework focuses on the characteristics of development, the standards for the built environment, and integration of uses to create more predictable development and desirable neighborhoods and communities.

The use of appropriate planning scales is at the core of context-sensitive planning. These distinct scales provide planners, public officials, and the public a better set of tools to understand and craft long-range policies, sector-wide strategies and place-specific standards. The Vision 2050 framework is organized around three planning scales: Market Areas, Planning Sectors, and Place Types. Together, these three planning types create a cohesive framework for walkable and resilient places.

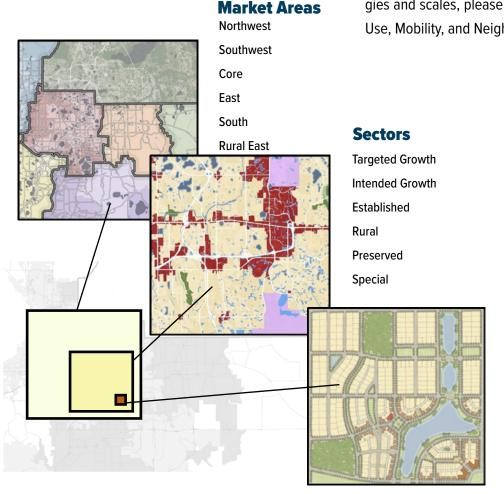
Market Areas describe the general character of geographical areas within the County. They inform and influence the structure of subsequent planning layers.

**Planning Sectors** are associated with specific long-range planning strategies that indicate whether an area should develop, redevelop or stay largely unchanged within the planning horizon.

Place Types define existing and future planning areas, including appropriate development densities and intensities. These typologies are classified as Centers, Corridors, and Neighborhoods.

For more information about the County's planning strategies and scales, please refer to Part I and Chapter 1 (Land Use, Mobility, and Neighborhoods) of Vision 2050.

## THE SCALES OF PLANNING



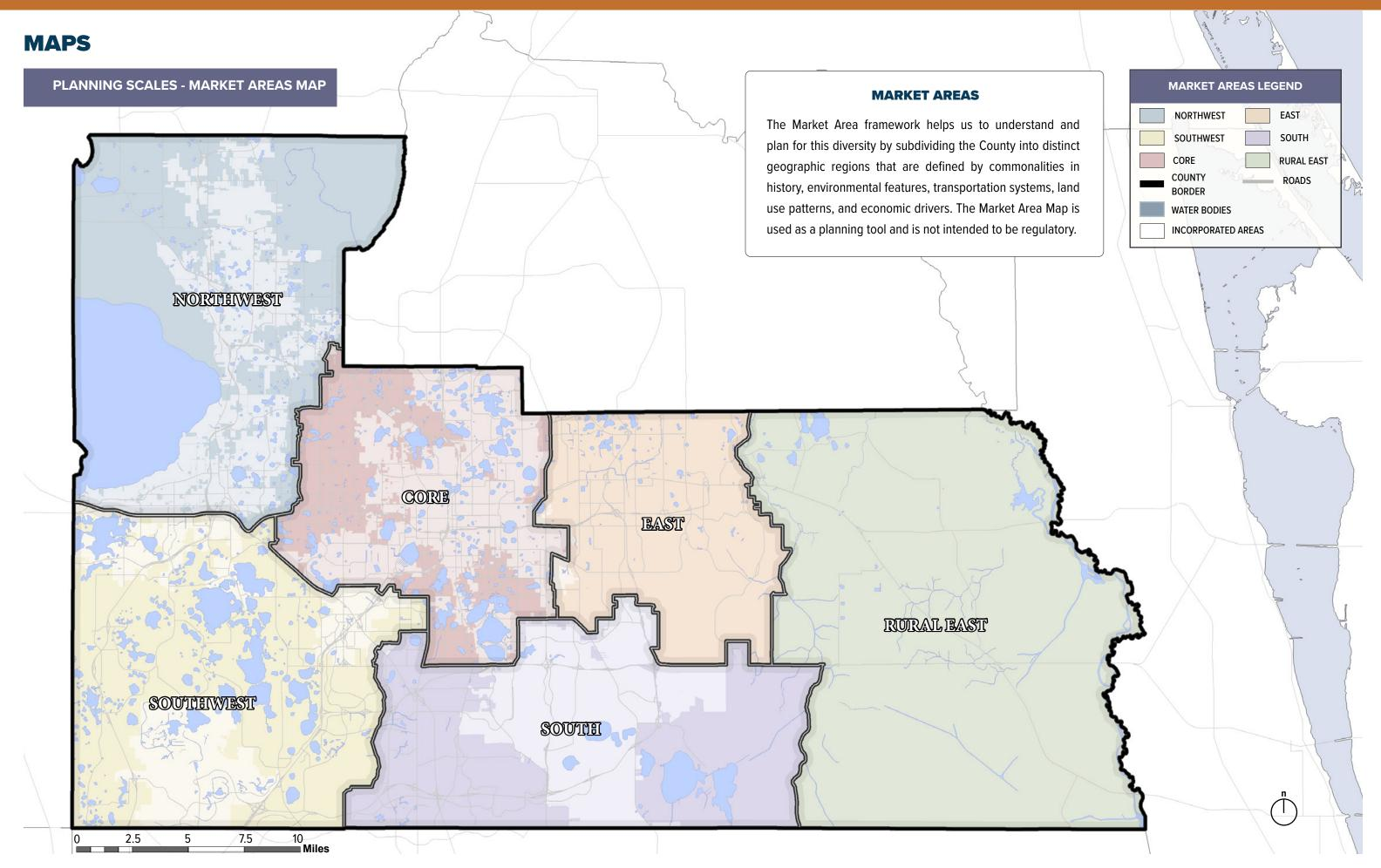
## Place Types

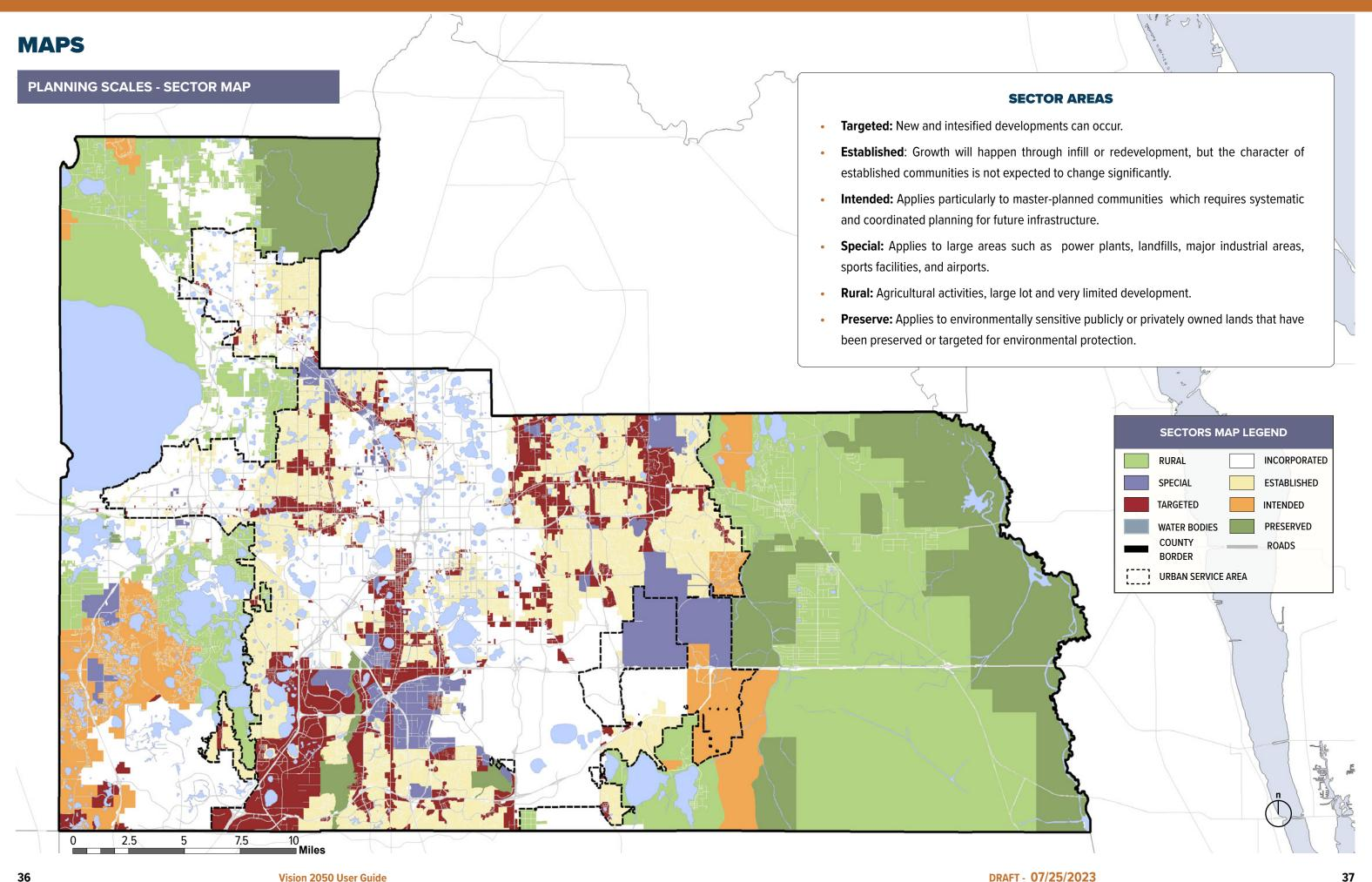
Centers

Neighborhoods

Corridors

Vision 2050 User Guide DRAFT - 07/25/2023





Part III Part III

